

The Carolina Crossroads Project Team Welcomes You

We're here to:

- Discuss the Carolina Crossroads I-20/26/126 Corridor Project
- Gather your input on study issues

We encourage you to submit a comment on the study.

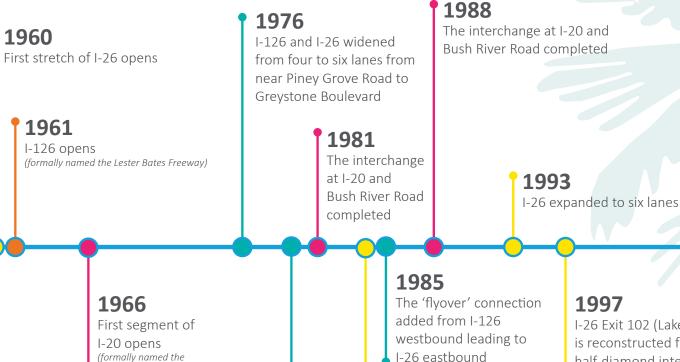






Corridor History

Strom Thurmond Freeway)



1984

The interchange at I-26 and St. Andrews upgraded

1979

Interstate widened to eight lanes from Greystone Boulevard across the Broad River to Elmwood Avenue/Huger Street I-26 Exit 102 (Lake Murray Blvd) is reconstructed from a half-diamond interchange into a six-ramp partial-cloverleaf

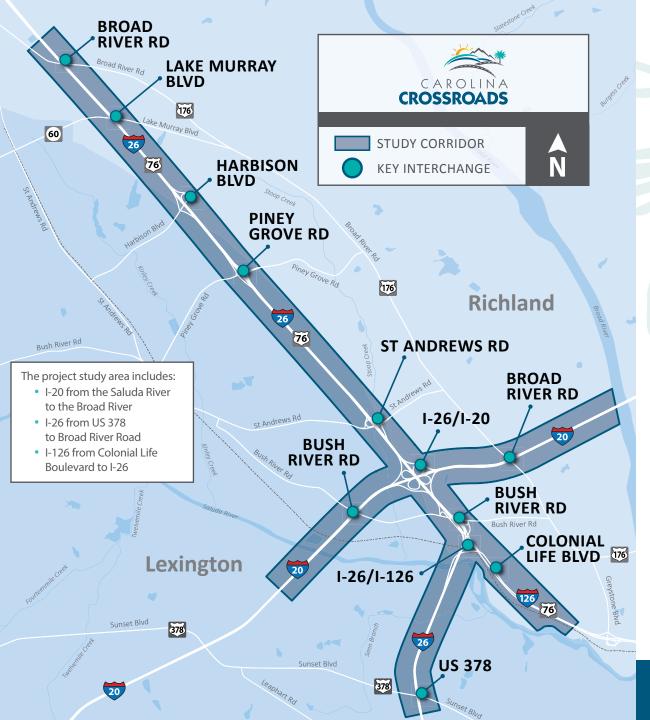
2011

Studies were undertaken but funding was uncertain









Carolina Crossroads is a State Priority

- Developed initially in the 1950s and no longer meets current traffic demands
- Major hub for the Midlands' commuters, travelers and commerce

The I-20, I-26 and I-126 interstate corridor is the crossroads of the state's economy.





Project Phasing

PHASE 2:

Notice of Intent (NOI) to prepare an EIS and Scoping (July 24, 2015)

WE ARE HERE

PHASE 1:

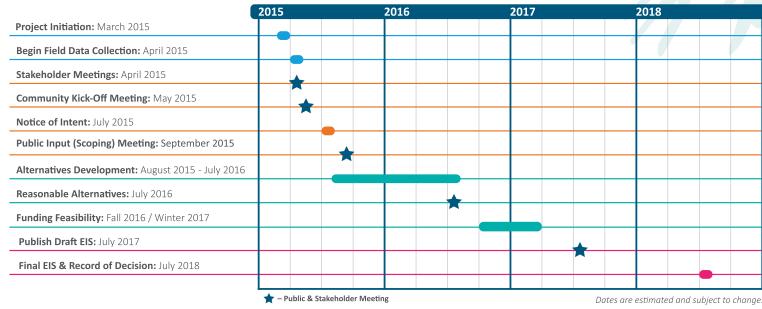
Compare alternatives and prepare a Draft EIS and a Final EIS PHASE 3:



Project Delivery/ Construction

36 Months: July 2015–July 2018

• PHASE 1 & 2 TIMELINE



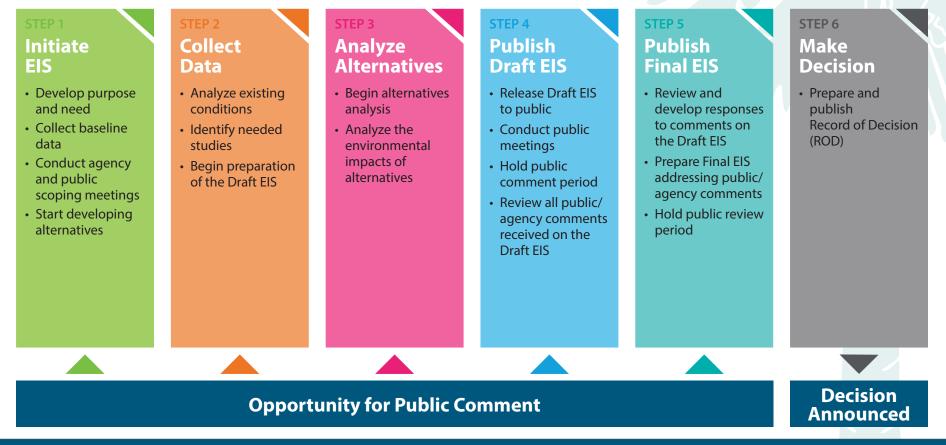






National Environmental Policy Act

- An Environmental Impact Statement (EIS) is required by NEPA and is administered by FHWA
- Provides for informed decision-making
- Includes partners in the process
- Considers a wide variety of factors









ENVIRONMENTAL STUDIES



Threatened/endangered species



Wetland and water quality



Air quality



Community impacts



Historic and cultural sites

Social and economic resources

Noise environs

Environmental Impact Statement (EIS)

EIS PROCESS

- Gathers information on existing conditions:
 - » Natural Resources
 - » Human Environment
 - » Physical Resources
- Considers a range of reasonable alternatives.
- Analyzes the potential impacts on existing conditions resulting from the alternatives.
- Complies with other applicable environmental laws and executive orders.







What is Scoping?

- An open process involving the public and federal, state and local agencies
- Identifies the major and important issues for consideration in the Environmental Impact Statement

Why Do We Do Scoping?

• To take your input to help us narrow the focus of the study







What is the Purpose and Need of the Project?

Preliminary Need Components

- » Reduce congestion
- » Improve system linkages
- » Improve safety
- » Accommodate future increases in traffic

Input Needed

- » Do you agree?
- » What else would you add?







What is the Range of Alternatives to be Evaluated?

Is mass transit an option?

- » Park & Rides
- » Bus Rapid Transit
- » Light Rail
- » Commuter Rail
- » High Occupancy Lanes
- » Bicycle/Pedestrian Facilities

Would traffic management technology improve operations?

- » Information Technology Systems
- » Ramp Metering
- » Ramp Signal Timing

Could you make improvements within the existing corridor?

- » Add lanes/widen
- » Interchange improvements/replacements

Would a new alignment improve operations in the existing corridor?

» Northern Connector or other new alignment roadways

Would improvements in the regional transportation network improve operations in the existing corridor?


» Widen Broad River Road or other roadway improvements

Can we leave the existing corridor as it is and do nothing?









Will You Volunteer for the Noise Advisory Board?

Live in a neighborhood or own a business adjacent to the Carolina Crossroads I-20/26/126 Corridor Project?

REQUIREMENTS:

• Must live or own a business in the corridor

DUTIES:

- Provide noise-related information and concerns to the project team
- Help disseminate project information related to the noise analysis for the project

COMMITMENT:

- Attend an initial meeting in fall 2015 to learn about Noise Advisory Board goals and objectives
- Attend up to two additional Noise Advisory Board meetings during the next 36 months of the project

One representative from each neighborhood will be selected.











Visit the project website:

www.SCDOTCarolinaCrossroads.com



Email us:

info@CarolinaCrossroadsSCDOT.com



Call us: 1-800-601-8715







